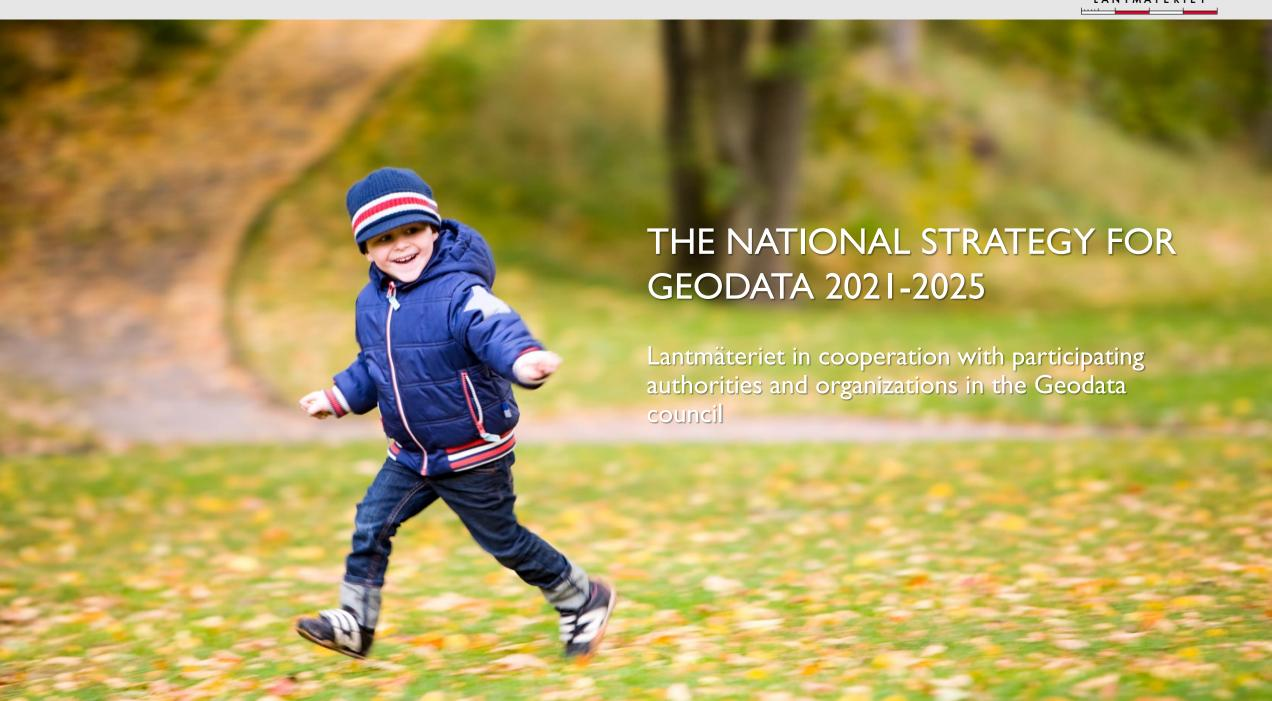
THE NEW GEODATASTRATEGY AND THE SDG: S

MAGDALENA ANDERSSON PATRIK BLOM







PARTICIPATING AUTHORITIES AND ORGANIZATIONS IN THE GEODATA COUNCIL

The national board of housing, building and planning,

The county administrative board of Värmland, The Swedish civil contingencies agency, The Swedish environmental protection agency, The Swedish maritime administration, Statistics Sweden,

Swedish association of local authorities and regions

Swedish university for agricultural sciences Swedish meteorological and hydrological institute

The Swedish forest agency,
The Swedish transport administration
Swedish agency for Marine and water
management
The City of Malmö



VISION

"Open and usable public geodata are the foundation for a robust and sustainable Sweden, freely available for the whole society."



GOAL

Geodata is open

Geodata is available

3


Geodata is useful

Collaboration is well developed

4



CHALLENGES FOR SOCIETY





CHALLENGES FOR SOCIETY



Sustainable city development

Smart rural areas





Climate adaptation

A secure and robust society






GEODATASTRATEGY AND THE SDG: S



- Leave no one behind
- Data-driven decions-making







LANTMÄTERIET – JUST A FEW EXAMPLES RELATED TO THE REAL PROPERTY REGISTER



EQUAL RIGHTS TO OWNERSHIP, BASIC SERVICES, TECHNOLOGY AND ECONOMIC RESOURCES

Secure tenure, access to land, equal rights

Real Property Register

- Cadastre
- Land Registration
- Rights and restrictions

Quality improvement, systematic and strategic

Legal and technical development



Smarter planning and building process

Leading role in Cooperation with other authorities

Development of a national platform

Cadastral Surveying



Water management

Co-operation with other authorities

Real Property
Register – Rights and
restrictions

Network Hydrography

National Coastline

Height System, RH 2000




Sustainable infrastructure

Administrative Boundaries, property division

Digital register map, mapping information

Real Property Register – Rights and restrictions



Eco-systems and forestry

Cadastral division, boundaries

Trial with collecting data on boundaries from forestry sector

Geodetic data, Network RTK

Real Property
Register – Rights and
restrictions



Public access to information

The right to take part of information according to laws and regulations

- Real Property Register

E-services